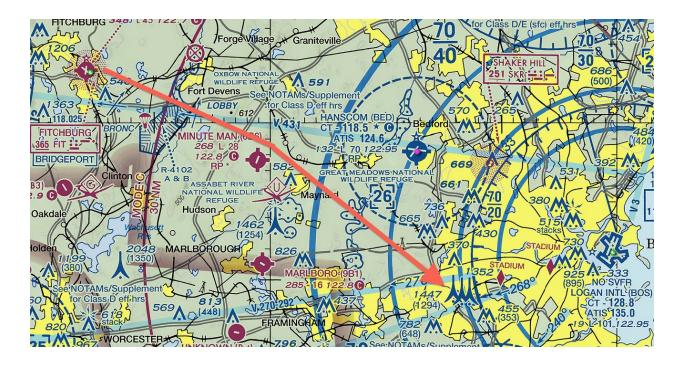
Boston City Tour - How To Do It




By Dave Dion

Here's how I've flown the Boston City Tour many times:

> Depart FIT and VFR navigate toward Stow Airport at 3,000 MSL. Continue your VFR navigation to the Needham Towers (three very tall towers just South of the Mass Pike and I-95 / Rte 128 intersection; the towers are ~1300 feet AGL); see sectional below - arrow points to the Needham Towers. Descend to 2,500 MSL approaching the Needham Towers as the bottom of Boston Class B is 3,000 in that area.



- > Contact Boston on 124.4; use Stow for positional location (e.g., 5 miles Southeast of Stow); or put Bedford or Boston in the GPS for a position off those locations. You'll get a squawk and Boston will ask for your intentions. Say "I'd like to do the City Tour today if possible". Boston will coordinate your entry into Class B with Logan Tower or Boston Skyway (the helicopter controller). If there's a delay, start a 360 just to the West of the Needham Towers (remember to the West of the towers, the bottom of Class B is 3,000; to the East of the towers, the bottom of Class B is 2,000).
- > Boston will direct you to Tower (or Skyway) for clearance in. Upon check in say "Boston Tower, Aircraft 123 VFR at 2,500 at the Needham Towers". Here's what you will get back: "Aircraft 123 you are cleared into Class B at or below 2,000". Sometimes you will be issued a "qualifier" (e.g., "Stay at or above 1,500" or "Stay South of the Charlestown Bridge" or "Stay West of the Boston Inner Harbor"). REPEAT BACK your Class B clearance !!!
- > Proceed inbound. Here's what I like to do:
 - Descend to 1,500 (if OK) and fly North of the Charles River aiming for the Harvard football stadium (see picture).



 Keep heading toward Cambridge / Sommerville (MIT area; North of the Charles River) then a right hand turn at the Bunker Hill Monument to South; down Boston "Inner" Harbor (see picture below - it shows the Coast Guard Station, North End "Little Italy", & Financial District). Logan will be on your left.




• Take a right hand turn around the Financial District to West (see picture below).



• Heading West - say hello to the John Hancock and Prudential Buildings.



Next - do your very own Fenway Park flyby (Go BoSox !!!).



- Then continue West down the Mass Pike departing Boston to the West.
 - Tower will ask you if you are departing Class B Airspace (they are watching;-) and they will hand you off to Boston Approach or you may return VFR to FIT.

Notes:

- a. Keep 2,000 feet laterally from tall buildings
- b. I've done the City Tour from the North Shore (entry from Salem)
- c. Ask for another "circuit" if possible (it's hard to take it all in on one pass; especially for your passengers); if one circuit was enough for you too ... there's always the next time
- d. Thank Tower on the way out ("very awesome Tower !!!")